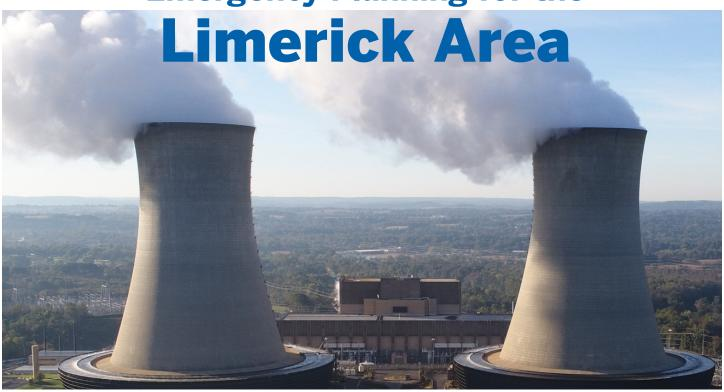


**Emergency Planning for the** 



Important Safety Information For Your Community and Annual Needs Survey

2023/2024

Please read the entire brochure or have someone translate it for you. Discuss this information with members of your family, and then keep the brochure in a convenient place for future use.

#### **ESTA INFORMACIÓN ES IMPORTANTE**

Por favor lea este panfleto o busque a alguien que se lo lea. Comparta esta información con su familia y mantenga este panfleto en un lugar conveniente para un uso futuro. Si necesita obtener copia de este panfleto en español, por favor llame al Centro Hispano Daniel Torres, al 610-685-1260.

# What to Do in an Emergency

### **Monitor and Prepare**

Tune your radio or TV to one of the stations listed in this brochure. Monitor the radio or TV for emergency information and follow emergency instructions. People should prepare for possible evacuation (e.g. reunite with family members, assemble emergency kits, provide for pet needs, keep off of the road as much as possible).

#### **Keep Phone Lines Open**

Please do not make unnecessary phone calls. Leaving phone lines open for emergency workers will help everyone involved. If you require assistance, call the emergency phone numbers broadcast on the radio or TV.

#### **Shelter-in-Place**

Go indoors and stay there. Close all doors and windows and shut off any systems that draw in outside air, such as furnaces, fireplaces and air conditioners. Keep listening to the radio or TV for updates. Keep pets inside and shelter farm animals. If traveling in a vehicle, close windows and vents.

#### If Instructed to Evacuate

In an evacuation, people in the affected area will be asked to go to local reception centers listed within this brochure. After this, they can stay at specified mass care centers or with friends or relatives outside the evacuation zone.

Please do not try to pick up children or others at schools, hospitals, nursing homes or overnight campgrounds. These facilities will be following their own emergency plans, and you would most likely miss connections. If evacuated, students, hospital patients and nursing home residents will be accompanied to relocation centers where their needs will be addressed. To find out where people are being moved, stay tuned to the radio or TV.

Plan for three days away from home, locking up and turning appliances off as you would for a weekend vacation. Pack all necessary items (see "Emergency Supplies"). Evacuate everyone in your home, following directions given on the radio or TV. These routes will have been selected as the safest ways out of the affected area.

NOTE: If time permits and if safe to do so, the public is encouraged to alert neighbors, by means other than the telephone, to ensure they heard and understand the warning signals and have transportation to reception centers.

#### **Shadow Evacuation**

People should only evacuate when instructed to do so. Evacuation of individuals not within the declared evacuation area could impede evacuation traffic flow. Monitor the radio or TV and prepare to follow instructions.

#### **Staged Evacuation**

You may be instructed to shelter-in-place until people in a higher risk area are evacuated. Monitor the radio or TV and prepare to follow instructions.

#### **Information for Farmers**

When advised to do so, remove all livestock from pasture, shelter if possible and provide them with stored feed and protected water. The county U.S. Department of Agriculture representative will provide further instructions regarding the protection of livestock and foodstuffs.

#### School Information

If your child's school is in session at the time evacuation is recommended, children attending schools located within the emergency planning zone will be transported to designated host schools outside the area. They will remain under supervision until reunited with parents or guardians. These host schools have been planned to coincide with main evacuation routes. Children whose

homes are inside the emergency planning zone, but who attend school outside the emergency planning zone, will not be sent home if an evacuation is recommended. They will follow the specific plans designated in the district's emergency procedures. See the "County-specific School Information" within this brochure or contact school officials for more information.

#### **Non-Public School and Day Care Information**

Parents and guardians with children attending non-public schools or at day care facilities within the emergency planning zone should become familiar with the facilities' emergency plans. Contact the facility operator for more information.

# How to Prepare for an Emergency

You never know when you might have to leave your home on short notice. A nuclear incident is only one possibility. Floods, fires, chemical spills or severe illness could occur at any time. Preparing now will help you respond more quickly in any emergency.

#### **Emergency Kit**

Keep an emergency kit – portable radio, flashlight, extra batteries, extra car keys, first aid kit and other items – in a special place that the whole family can easily locate. Include this booklet in your emergency kit with your location marked on the map. Write a list of the items you would want to take if you had to leave home quickly and post the list in a convenient spot. Be sure to keep a supply of all the items on your list. Gather any important documents that you might need in an emergency

### **Transportation**

Maintain your vehicle in good running order or go to the closest event bus pickup point (noted later in this brochure) to your location to get to the identified reception center. If you will need transportation in an emergency, use the attached reply card to notify local authorities now.

and keep them together in a safe place that you can access quickly and easily.

#### **Pets**

Service animals will be permitted inside reception centers or shelters.

Pet sheltering information will be available at the reception centers and shelters for your area.

Contact your respective County Emergency Management Agency for additional information.

# **Emergency Supplies**

General first aid kit and any special medication
Cash, credit, or ATM cards
Important documents
Change of clothing
Personal health products (toothbrush, eye care, sanitary products, etc.)
Baby formula, diapers, car seat, toys
Special dietary foods
Pet related supplies



# **Nuclear Power**<a href="mailto:and-public Safety">and Public Safety</a>

#### **Benefits and Potential Risks of Nuclear Power**

Used properly, nuclear fission (the "splitting" of uranium atoms) is a safe, dependable source of electricity. It is reasonable, though, to be concerned about what might happen in the event of a serious incident at a power plant.

A power plant reactor cannot produce a nuclear explosion. The uranium fuel contains very little fissionable material. The complex structure of a nuclear power plant is designed to prevent the release of radiation. A serious incident, however, could allow some radiation to escape and be carried away from the plant by the wind. The degree of risk to the public would depend on the size of the plume, the direction and speed of the wind, and other factors.

#### **Emergency Planning for the Limerick Area**

Special plans have already been developed to protect the public in the event of a nuclear incident in your area. These plans give specific attention to people who – like you – live, work or visit within 10 miles of a nuclear power plant. Procedures are in place to help protect you and other members of the public in the unlikely event of a nuclear emergency. If necessary, area officials would declare an emergency and take measures to ensure public safety.

This informational packet addresses procedures for the Limerick area. Please read and save this material for future reference.

Although it specifically addresses a potential nuclear accident, much of the information is useful in any major emergency.

#### Warning Sirens

If you hear a siren, you should tune to one of the Emergency Alert System (EAS) stations listed in this brochure for official information.

The sirens are full volume tested semi-annually in June and December. A monthly test is also conducted which operates the sirens for less than one minute.

A siren may malfunction and inadvertently sound. If you feel a siren is malfunctioning, please contact your county emergency management officials at the numbers below:

Berks County (610) 655-4921 Montgomery County (610) 631-6530 Chester County (610) 344-5000 or (800) 732-1580

#### Public Inquiry Telephone Numbers

Berks County (610) 320-6150 Montgomery County (610) 631-3000 Chester County (610) 344-6480

#### Shelter-in-Place or Evacuation

Officials might recommend that people either take shelter indoors or evacuate an area. It is critically important that you follow the recommended course of action. Staying home when instructed to evacuate or driving around when urged to stay indoors could expose you to danger unnecessarily.

**NOTE:** If you or someone you know might not respond to warning sirens or tv or radio broadcasts due to impaired hearing or other factors, please contact your County Emergency Management Agencies to register.

#### Potassium Iodide (KI)

Potassium lodide (KI) is a nonprescription drug that may prevent the thyroid from absorbing radioactive iodine. KI is one type of protective action that may be recommended during a nuclear incident. KI should only be taken at the direction of the appropriate state and local authorities. Consult your physician if you have concerns about the safety of KI for your child or yourself. KI is effective in blocking the absorption of radioactive iodine only. Since it does not block the absorption of any other radioactive material, evacuation or sheltering in place may be the most effective and preferred protective actions. Residents living within the 10-mile radius, who have not already done so, may obtain more information about KI or obtain KI by contacting:

Pennsylvania Department of Health at 1-877-PA-HEALTH or www.health.pa.gov

#### **Classification of Accidents**

There are four accident classifications used to describe nuclear emergencies. We contact federal, state and local authorities in each of the following situations:

**UNUSUAL EVENT** — A situation is in progress or already completed which could potentially degrade the plant's level of safety or indicate a security threat to the facility. No releases of radioactive material requiring offsite actions are expected unless safety systems degrade further.

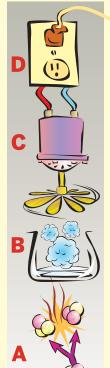
**ALERT** — Events are in progress or have occurred which have (or could) substantially degrade the plant safety; or, a security event that could threaten site personnel or damage to site equipment is in progress. Any offsite releases of radioactive material that could occur are expected to be minimal and far below limits established by the Environmental Protection Agency's (EPA) protective action guides (PAGs).

**SITE AREA EMERGENCY** — Events are in progress or have occurred which have caused (or likely will cause) major failures of plant functions that protect the public, or involve security events with intentional damage or malicious acts that could lead to the likely failure of (or prevent effective access to) equipment needed to protect the public. Any offsite releases of radioactive material are expected to remain below EPA PAG exposure levels beyond the site boundary.

**GENERAL EMERGENCY** — Events are in progress or have occurred which: a) have caused (or shortly will cause) substantial reactor core damage, with the potential for uncontrolled releases of radioactive material; or, b) involve security events that deny plant staff physical control of the facility. Offsite releases can be reasonably expected to exceed EPA PAG exposure levels beyond the plant site.

# What You Need to Know About Nuclear Power Plants and Radiation

#### **How Do Nuclear Plants Work?**



Power plants create electricity by running steam turbines, which are powered either by fossil fuels – coal, oil, natural gas – or by nuclear power. Nuclear technology produces energy by splitting uranium atoms in a process called fission. (A) Fission generates heat that (B) boils water for the steam that runs the (C) turbines, which produce the (D) electricity that we all use – making, for instance, (E) toast for breakfast.

In a nuclear power plant, pea-sized uranium pellets are stacked inside long, thin fuel rods, which are grouped in "assemblies" inside a reactor "core." The core is encased in a very thick steel capsule, and the entire reactor is further protected by an airtight steel and concrete building called a "containment." This complex structure is designed to help ensure the safe utilization of nuclear power.

#### **How Do We All Benefit From Nuclear Power?**

Any fuel used to produce energy also produces waste. Byproducts of coal-burning include smoke, ashes and slag. Even with the latest technologies, it is impossible to prevent some of this waste from reaching the environment outside the power plant. Nuclear power generation, on the other hand, produces waste primarily in the form of spent fuel, which is not released into the environment. Besides helping to protect

the environment, nuclear energy is also highly efficient, producing vastly more energy for its weight than coal or oil. We would have to burn more than 120 gallons of oil or up to a ton of coal to produce the same amount of energy as that found in a single pellet of uranium.

#### What Is Radiation?

Radiation is energy in the form of rays or particles. Some atoms – the ones we call radioactive – are unstable. As they go through a natural process called "decay" in which they change into a stable atom, they throw off rays or particles called radiation. Radiation is exactly the same, whether from nature, or medical or industrial activities.

Radiation is measured in millirems. On average, a person receives about 300 millirem of radiation annually from natural sources and another 300 millirem or so from X-rays and other medical procedures. It takes more than 35 times this much — over 20,000 millirem in a single day — to produce identifiable effects in the body. Federal regulations allow workers to receive up to 5,000 millirem of radiation in the course of a year's work.

## For More Information, Please Visit:

www.dep.pa.gov/Business/RadiationProtection/Pages/default.aspx www.nrc.gov www.nei.org www.hps.org/publicinformation/Radterms www.emergency.cdc.gov/radiation

## **Evacuation Routes**



Know your location on the map and mark it. Some primary evacuation routes are listed below. In an emergency, follow the directions given on the radio or TV, even if different from those shown below. Broadcasted directions will be based on actual road and weather conditions and wind direction – helping to ensure your safety as you leave the evacuation area. Report to the identified reception center. If you need a temporary place to stay, the center will provide directions to a mass care center nearby. For those who require transportation assistance, call the transportation assistance numbers listed below for your area.

### **Berks County**

#### **Amity Township (Amity Gardens)**

**Evacuation Route:** Take Route 422 West to the

reception center.

Reception Center: Exeter Township Building, East

of Reading.

**Transportation Assistance Number:** 

(610) 689-6000

#### **Amity Township (East)**

Evacuation Route: Take Route 662 North to Route

73 East to reception center.

Reception Center: Oley Township Reception Center

**Transportation Assistance Number:** 

(610) 689-6000

#### **Boyertown Borough**

**Evacuation Route:** Take Route 73 West to reception

center.

Reception Center: Oley Township Reception Center

**Transportation Assistance Number:** 

(610) 369-3028

#### **Colebrookdale Township**

(West of Route 100)

**Evacuation Route:** Take Route 73 West to the

reception center.

Reception Center: Oley Township Reception Center

**Transportation Assistance Number:** 

(610) 369-3028

## Colebrookdale Township

(East of Route 100)

**Evacuation Route:** Take Route 100 North to Route

29 North to the reception center.

Reception Center: Emmaus High School, Emmaus.

**Transportation Assistance Number:** 

(610) 369-3028

#### **Douglass Township (South)**

Evacuation Route: Take Route 662 North to Route

73 East to the reception center.

Reception Center: Oley Township Reception Center

**Transportation Assistance Number:** 

(610) 367-8500

#### **Douglass Township (North)**

**Evacuation Route:** Take Route 562 West to Route 662 North to Route 73 East to the reception center.

Reception Center: Oley Township Reception Center

**Transportation Assistance Number:** 

(610) 367-8500

#### **Earl Township**

**Evacuation Route:** Take Route 562 West to 662 North to Route 73 East to the reception center. **Reception Center:** Oley Township Reception Center

**Transportation Assistance Number:** 

(610) 367-8920

#### **Union Township**

Evacuation Route: Take Route 724 West to the

reception center.

Reception Center: Robeson Township Building.

**Transportation Assistance Numbers:** (610) 385-3769 or (610) 582-3769

#### **Washington Township**

Evacuation Route: Take Route 100 North to Route

29 North to the reception center.

Reception Center: Emmaus High School, Emmaus.

**Transportation Assistance Number:** 

(610) 845-7760

### **Pick-up Points**

#### **Boyertown Bus Routes**

#### (Municipal Pick-up Points)

#### Schedule 1

- S. Reading Ave. & Walker Dr.
- S. Reading Ave. & College, Walnut, & W. Second Street "Hub"
- E. Philadelphia Ave. at Chestnut St. Inner Core Lot

#### Schedule 2

- Second & Madison Sts.
- Third & Madison Sts.
- Fourth & Madison Sts.
- Fifth & Franklin Sts. Tot Lot

#### Schedule 3

- N. Reading Ave. & Spring St.
- The Senior Center

#### Schedule 4

- W. Philadelphia Ave. & Walnut St.
- W. Philadelphia Avenue & Orchard Hills

#### Schedule 5

- Borough Hall Lot
- E. Philadelphia Ave. & Franklin St.
- E. Philadelphia Ave. at Chestnut St. Inner Core

# Berks County-Specific School Information

#### **School District: Daniel Boone**

Risk Schools: Daniel Boone Middle School Daniel Boone Area Primary Center Daniel Boone Area Intermediate Center Host School: Daniel Boone High School

#### **School District: Boyertown Area**

Risk Schools: Boyertown Senior High

Middle School East Middle School West

Host School: Keystone Hall, Kutztown University

Risk Schools: Boyertown Elementary

Colebrookdale Elementary New Hanover Elementary

**Host School:** Kutztown Area Middle School **Risk Schools:** Gilbertsville Elementary

Pine Forge Elementary

Host School: Kutztown Elementary School

\*Please refer to your district's plans and procedures for the most up to date information.

### **Chester County**

#### **Charlestown Township**

**Evacuation Route:** Take Route 29 South to Route 202

South to the reception center.

Reception Center: Stetson Middle School (Route 202

South of West Chester).

**Transportation Assistance Number:** 

(610) 240-0326

**East Coventry Township** 

Evacuation Route: Take Route 23 West to the reception

center.

**Reception Center:** Twin Valley Fire Department.

**Transportation Assistance Number:** 

(610) 495-5443

**East Nantmeal Township - West** 

Evacuation Route: Take Route 401 West to the

reception center.

**Reception Center:** Twin Valley Fire Department.

**Transportation Assistance Number:** 

(610) 458-5780

**East Nantmeal Township - East** 

**Evacuation Route:** Take Route 100 South to Route 113 South to Route 30 Bypass West to 322 East to the reception center.

Reception Center: Downingtown High School West,

Downingtown.

**Transportation Assistance Number:** 

(610) 458-5780

**East Pikeland Township** 

Evacuation Route: Take Route 113 South to

Gordon Drive to Route 100 South to the reception center. **Reception Center:** W. Whiteland Township Building (Route 100 South of Business Route 30 at Commerce Drive).

**Transportation Assistance Number:** 

(610) 933-1770

**East Vincent Township** 

**Evacuation Route:** Take Route 23 East to Route 113 South to Gordon Drive to Route 100 South to the reception center.

Reception Center: W. Whiteland Township Building (Route 100 South of Business Route 30 at Commerce Drive)

**Transportation Assistance Number:** 

(610) 933-4424

North Coventry Township - South

Evacuation Route: Take Route 100 South to Route 23

West to the reception center.

**Reception Center:** Twin Valley Fire Department.

**Transportation Assistance Number:** 

(610) 323-1694

North Coventry Township - North

Evacuation Route: Take Route 724 West to the

reception center.

Reception Center: Robeson Township Building.

**Transportation Assistance Number:** 

(610) 323-1694

#### Phoenixville Borough - North

**Evacuation Route:** Take Route 23 East to Route 252

South to the reception center.

**Transportation Assistance Number:** 

(610) 933-3500

#### Phoenixville Borough - South

Evacuation Route: Take Route 29 South to Route 202

South to the reception center.

Reception Center: Stetson Middle School (Route 202,

South of West Chester).

**Transportation Assistance Number:** 

(610) 933-3500

#### Schuylkill Township (East)

**Evacuation Route:** Take Route 23 East to Route 252

South to the reception center.

Reception Center: Stetson Middle School (Route 202

South of West Chester).

**Transportation Assistance Number:** 

(610) 933-5843

#### **Schuylkill Township (West)**

**Evacuation Route:** Take Route 29 South to Route 202

South to the reception center.

Reception Center: Stetson Middle School (Route 202

South of West Chester).

**Transportation Assistance Number:** 

(610) 933-5843

#### **South Coventry Township**

**Evacuation Route:** Take Route 23 West to the reception

center.

**Reception Center:** Twin Valley Fire Department.

**Transportation Assistance Number:** 

(610) 469-0444

#### **Spring City Borough**

**Evacuation Route:** Take Route 724 East to Route 23 E. to Route 113 South to Gordon Drive to Route 100 South to the reception center.

**Reception Center:** W. Whiteland Township Building (Route 100 South of Business Route 30 at Commerce

**Transportation Assistance Number:** 

(610) 948-3660

#### **Upper Uwchlan Township**

**Evacuation Route:** Take Route 100 South to Route 113 South to Route 30 Bypass West to Route 322 East to the reception center.

**Reception Center:** Downingtown High School West, Downingtown.

**Transportation Assistance Number:** 

(610) 458-9400

#### **Uwchlan Township**

**Evacuation Route:** Take Route 113 South to Gordon Drive to Route 100 South to the reception center. **Reception Center:** W. Whiteland Township Building (Route 100 South of Business Route 30 at Commerce Drive).

#### **Transportation Assistance Number:**

(610) 363-9450

#### **Warwick Township**

**Evacuation Route:** Take Route 23 West to the reception center

**Reception Center:** Twin Valley Fire Department.

Transportation Assistance Number:

(610) 286-5557

#### **West Pikeland Township**

**Evacuation Route:** Take Route 113 South to Gordon Drive to Route 100 South to the reception center. Reception Center: W. Whiteland Township Building (Route 100 South of Business Route 30 at Commerce Drive).

#### **Transportation Assistance Number:**

(610) 827-7660

#### **West Vincent Township**

**Evacuation Route:** Take Route 100 South to Route 113 South to Route 30 Bypass West to Route 322 East to the reception center.

**Reception Center:** Downingtown High School West,

Downingtown.

#### **Transportation Assistance Number:**

(610) 458-7444

## **Municipal Pick-up Points**

#### I. Phoenixville Borough

Contact Borough Hall for exact pick-up times and locations.

#### **North Side**

- Filmore & Franklin Sts.
- Dayton & St. Mary's Sts.
- Black Rock Boat Launch at Rt. 113
- 400 Blk. of High St. next to Friendship Fire Company
- Township Line & Mowere Rds.
- · Fairview & Grant Sts.

#### **Downtown Area**

- Bridge & Main Sts.
- · Buchanan & Morgan Sts.
- 330 Bridge St.
- Main Street & Washington Ave.

#### **East Side**

- Second Ave. & Main St.
- 785 Starr St.
- Second Ave. & Lincoln Ave.
- Second Ave. & Carson St.

#### **West Side**

- · Wheatland & Mason Sts.
- 1050 W. Bridge St.
- 1200 Gay St.

- Nutt Rd. & Bridge St.
- 1200 Lane Ave. (At Water Tank)
- · Chester Ave. & Paradise St.
- · Morris St. & Lincoln Ave.
- · Harvest Lane at W Pothouse Rd.
- Village at Eland & Rt. 113
- 1200 S. Main St.

#### **II. Spring City Borough**

Contact Borough Hall for exact pick-up times and locations.

- Church St. & Bridge St.
- Church St. & Yost Ave.
- · Church St. & New St.
- Church St. & Hall St.
- Church St. & Chestnut St.
- · Church St. & Poplar St.
- Church St. & Washington St.
- Church St. & Walnut St.
- · Church St. & Pikeland Ave.
- Main St. & Walnut St.
- Main St. & Poplar St.
- Main St. & Chestnut St.
- · Main St. & Hall St.
- · Main St. & New St.
- Main St. & Yost Ave.
- Main St. & Bridge St.
- Bridge St. & Penn St.
- Ridge Ave. & Glass St.
- Bridge St. & Glass Ave.

# **Chester County-Specific School Information**

#### **School District: Owen J. Roberts District Schools**

Risk Schools: All

**Host Schools:** Twin Valley H.S./M.S., Twin Valley Elementary Center

#### **School District: Phoenixville Area School District**

Risk School: Phoenixville H.S.

**Host School:** Tredyffrin-Easttown Middle School

Risk Schools: Phoenixville Middle School

Schuylkill Elementary Barkley Elementary Manavon Elementary

Phoenixville Area Early Learning Center

Host School: Conestoga High School
School District: Downingtown Area School

## School District: Downingtown Area School District

**Risk School:** All students living in the Emergency Planning Zone

**Host School:** Retained at Downingtown High School (East) after normal dismissal time

#### **School District: Great Valley School District**

**Risk School:** Charlestown Elementary **Host School:** Great Valley High School

\*Please refer to your district's plans and procedures for the most up to date information.

### **Montgomery County**

**Collegeville Borough** 

**Evacuation Route:** Take Germantown Pike East, right on

Chemical Road to the reception center.

Reception Center: Plymouth Meeting Metroplex.

**Transportation Assistance Number:** 

(610) 489-1422

**Douglass Township** 

Evacuation Route: Take Route 100 North to Route 29

North to the reception center.

Reception Center: Emmaus High School, Emmaus.

**Transportation Assistance Number:** 

(610) 367-0984

**Green Lane Borough** 

Evacuation Route: Take Route 63 East to Route 113

North to the reception center.

Reception Center: County Line Plaza, Telford.

Transportation Assistance Number:

(215) 234-9300

**Limerick Township** 

**Evacuation Route:** Take Ridge Pike East to Germantown Pike East, right on Chemical Road to the reception center.

Reception Center: Plymouth Meeting Metroplex.

**Transportation Assistance Number:** 

(484) 416-6441

**Lower Frederick Township** 

**Evacuation Route:** Take Route 29 North to Perkiomenville Road to Route 63 East to

Route 113 North to the reception center.

**Reception Center:** County Line Plaza, Telford. **Transportation Assistance Number:** 

(610) 287-4434

**Lower Pottsgrove Township** 

**Evacuation Route:** Take Route 663 North to Route 309

North to the reception center.

Reception Center: Southern Lehigh High School.

**Transportation Assistance Number:** 

(610) 960-1326

**Lower Providence Township** 

**Evacuation Route:** Take Route 363 South to Route 422 East to Route 202 North to Pennsylvania Turnpike East to

Exit 351 to Route 1 North to the reception center.

Reception Center: Neshaminy Mall, Cornwells Heights.

**Transportation Assistance Number:** 

(610) 539-5901

**Lower Salford Township** 

Evacuation Route: Take Route 113 North to the

reception center.

**Reception Center:** County Line Plaza, Telford.

**Transportation Assistance Number:** 

(215) 256-8087

**Marlborough Township** 

Evacuation Route: Take Route 63 East to Route 113

North to the reception center.

**Reception Center:** County Line Plaza, Telford.

**Transportation Assistance Number:** 

(215) 234-9300

**New Hanover Township** 

Evacuation Route: Take Route 663 North to Route 309

North to the reception center.

Reception Center: Southern Lehigh High School.

**Transportation Assistance Number:** 

(610) 323-1008

**Perkiomen Township** 

**Evacuation Route:** Take Route 29 South to Route 113 North to Route 73 East to Route 202 North to the reception

center.

Reception Center: Montgomery Mall, North Wales.

**Transportation Assistance Number:** 

(610) 489-4034

**Pottstown Borough (Central)** 

Evacuation Route: Take Route 100 North to Route 29

North to the reception center.

Reception Center: Emmaus High School, Emmaus.

**Transportation Assistance Number:** 

(610) 970-6500

**Pottstown Borough (North)** 

Evacuation Route: Take Route 663 (North Charlotte Street) to Route 309 North to the reception center.

Reception Center: Southern Lehigh High School. Transportation Assistance Number:

(610) 970-6500

**Pottstown Borough (East)** 

Evacuation Route: Take Route 422 Bypass West to the

reception center.

Reception Center: Exeter Township Building.

**Transportation Assistance Number:** 

(610) 970-6500

**Pottstown Borough (South)** 

**Evacuation Route:** Take Hanover Street South via Hanover Street Bridge to Route 724 West to the reception

center.

Reception Center: Robeson Township Building.

**Transportation Assistance Number:** 

(610) 970-6500

**Pottstown Borough (West)** 

Evacuation Route: Take Route 422 West to the

reception center.

Reception Center: Exeter Township Building.

**Transportation Assistance Number:** 

(610) 970-6500

#### **Royersford Borough**

**Evacuation Route:** Take Township Line Road to Ridge Pike East to Germantown Pike East, Right on Chemical

Road to the reception center.

**Reception Center:** Plymouth Meeting Metroplex.

**Transportation Assistance Number:** 

(484) 938-8739

#### **Schwenksville Borough**

Evacuation Route: Take Route 73 East to Route 202

North to the reception center.

Reception Center: Montgomery Mall, North Wales

**Transportation Assistance Numbers:** 

(610) 287-7442

#### **Skippack Township**

Evacuation Route: Take Route 113 North to

Route 73 East to Route 202 North to the reception center.

Reception Center: Montgomery Mall, North Wales.

**Transportation Assistance Number:** 

(610) 454-0909

#### **Trappe Borough (North of Main St.)**

**Evacuation Route:** Take Route 113 North to Route 73 East to Route 202 North to the reception center.

Reception Center: Montgomery Mall,

North Wales.

**Transportation Assistance Number:** 

(610) 933-9179

#### **Trappe Borough (South of Main St.)**

Evacuation Route: Take Ridge Pike East to

Germantown Pike East, right on Chemical Road to the

reception center.

**Reception Center:** Plymouth Meeting Metroplex.

**Transportation Assistance Number:** 

(610) 933-9179

#### **Upper Frederick Township**

Evacuation Route: Take Perkiomenville Rd. to Route 63

East to Route 113 North to the reception center. Reception Center: County Line Plaza, Telford. Transportation Assistance Number:

(610) 754-7385

#### **Upper Pottsgrove Township**

Evacuation Route: Take Route 100 North to Route 29

North to the reception center.

Reception Center: Emmaus High School, Emmaus.

**Transportation Assistance Number:** 

(610) 323-8675

#### **Upper Providence Township**

**Evacuation Route:** Take Route 422 East to Route 202 North to Pennsylvania Turnpike East to Exit 351, then

Route 1 North to the reception center.

Reception Center: Neshaminy Mall (Cornwells

Heights).

**Transportation Assistance Number:** 

(610) 933-9179

#### **Upper Salford Township**

**Evacuation Route:** Take Route 63 East to Route 113

North to reception center.

Reception Center: County Line Plaza, Telford. Transportation Assistance Number:

(610) 287-6160

#### **West Pottsgrove Township**

**Evacuation Route:** Take High Street West to Route 422

West to the reception center.

Reception Center: Exeter Township Building (East of

Reading).

**Transportation Assistance Number:** 

(610) 323-3721

### **Pottstown Pick-up Points**

(Contact Pottstown Borough Hall for exact pick-up times for your zone.)

#### Central Zone

St. Alovsius Church Social Hall

Beech & N. Hanover Sts.

**First Presbyterian Church** 

750 N. Evans & Nightingale

**Second Baptist Church** 

507 N. Adams St.

First Church of the Brethern

Fifth & York Sts.

**North Zone** 

**Pottstown YMCA** 

724 N. Adams & Jackson Sts.

St. Paul's United Church

927 Franklin & Grace Sts.

South Zone

**Holy Trinity Catholic Church** 

366 South St.

#### Fast Zone

**Richard Ricketts Community Center** 

Beech & N. Adams Sts.

**Robert P. Smith Towers** 

High & Washington Sts.

**Chesmont Professional Bldg.** 

13 Armand Hammer Blvd.

Church of the Nazarene

1045 Beech St.

**Goodwill Fire Company** 

High & S. Bailey Sts.

**Bethel Community Church** 

575 North Keim St.

**West Zone** 

St. Michaels Ukrainian Church

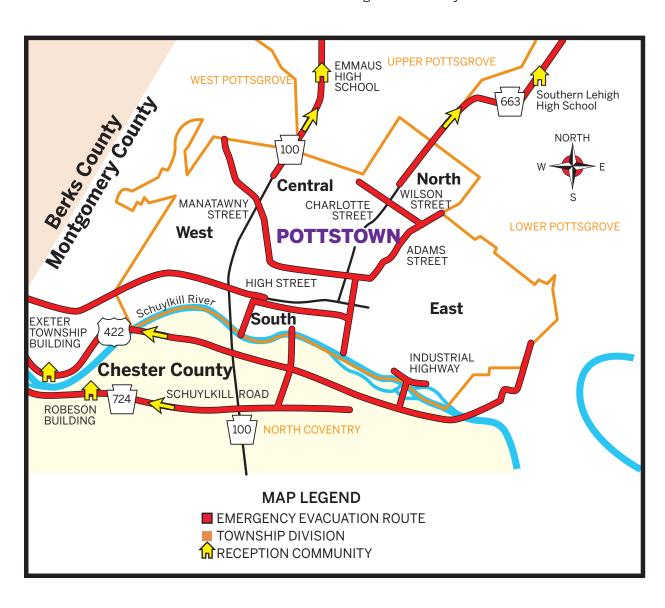
425 W. Walnut St.

Philadelphia Steam Fire Engine Co. #1

Chestnut & Penn Sts.

Ice House Steaks & Pizza

King & Manatawney Sts.



# Montgomery County-Specific School Information

School District: Methacton Risk Schools: All Public Schools

Host School: Norristown Area High School

**School District: Perkiomen Valley** 

Risk Schools: Perkiomen Valley High School Perkiomen Valley Middle School East Host School: North Penn High School

Risk Schools: Perkiomen Valley Middle School West

Schwenksville Elementary School Host School: Pennfield Middle School Risk Schools: Evergreen Elementary School

South Elementary School

Host School: Penndale Middle School Risk School: Skippack Elementary School Host School: Pennbrook Middle School

School District: Pottsgrove Risk Schools: All Public Schools

**Host School:** Southern Lehigh High School Complex (Center Valley-Lehigh County)

#### **School District: Pottstown**

Risk Schools: All Public Schools

Host School: Emmaus High School Complex

(Lehigh County)

#### **School District: Souderton Area**

Risk School: Salford Hills Elementary School Host School: Retained at Indian Valley Middle School

after normal dismissal time.

#### School District: Spring-Ford Area Risk School: All Public Schools

Host School: Montgomery County Community

College

#### **School District: Upper Perkiomen**

Risk School: All students living in the Emergency

Planning Zone.

**Host School:** Retained at Upper Perkiomen High School (Red Hill) after normal dismissal time.

#### **Vocational Schools**

Risk School: Western Montgomery Career and

**Technology Center** 

Host School: Upper Perkiomen High School

(Red Hill)

\*Please refer to your district's plans and procedures for the most up to date information.

## **Emergency Alert System**

The **Emergency Alert System** will provide you with official information in cases of tornadoes, floods, nuclear plant accidents or other emergencies. Turn on your radio or TV for official information and instructions.

## **Emergency Alert Stations**

#### **Berks County**

AM WEEU 830 WRAW 1340

FM WRFY 102.5 WBYN 107.5 WXAC 91.3

#### **Chester County**

FM WHYY 90.9\* WMGK 102.9\*

\* Primary Emergency Alert Stations

#### **Montgomery County**

AM KYW 1060 WNPV 1440 WNTP 990

ΙV

Pottstown Community Television (PCTV) Cable Channels 22, 28 & 98

# **Additional Information**

For more information on emergency planning in your area, please contact:

#### **Berks County**

Department of Emergency Services Direct Link Technology Center 2561 Bernville Road Reading, PA 19605 (610) 374-4800

#### www.BerksDES.com



#### **Attention Berks County Residents**

If you are a resident of Berks County and require special assistance during an emergency, please complete the on-line special needs survey at http://www.berksdes.com. After accessing the website, click on the "Berks County Special Needs Survey" link.

#### DO NOT COMPLETE THE **SURVEY ENCLOSED WITH THIS** BROCHURE.

If you do not have access to a computer or have additional questions, please call Berks DES at (610) 374-4800 ext. 8206.

#### **Montgomery County**

Division of Emergency Management 50 Eagleville Road Eagleville, PA 19403 (610) 631-6530

https://www.montcopa.org/132/ **Public-Safety** 



Montgomery County Department of Public Safety



@MCpublicsafety

#### **Chester County**

Department of Emergency Services Government Services Center 601 Westtown Road, Suite 012 West Chester, PA 19380-0990 (800) 732-1580

#### www.chesco.org/des



**Chester County Department** of Emergency Services



@CCDES

#### **Attention Chester & Montgomery County Residents**

Residents of Chester and Montgomery Counties should sign up to receive official alerts and notifications at:

#### ReadvChesCo:

www.readychesco.org

#### ReadyMontCo:

#### www.readymontco.org

This system provides direct and immediate information during an emergency and allows you to provide detailed and confidential information useful to your local emergency management agency. If you do not have access to a computer, a friend or family member can complete the online registration for you.

An instructional video is available at: www.readymontco.org

### **Pennsylvania Emergency Management Agency**

1310 Elmerton Avenue Harrisburg, PA 17110 www.pema.pa.gov

## **Constellation Energy Corporation**



Limerick Generating Station (constellationenergy.com)



@ConstellationEG